



# European Union



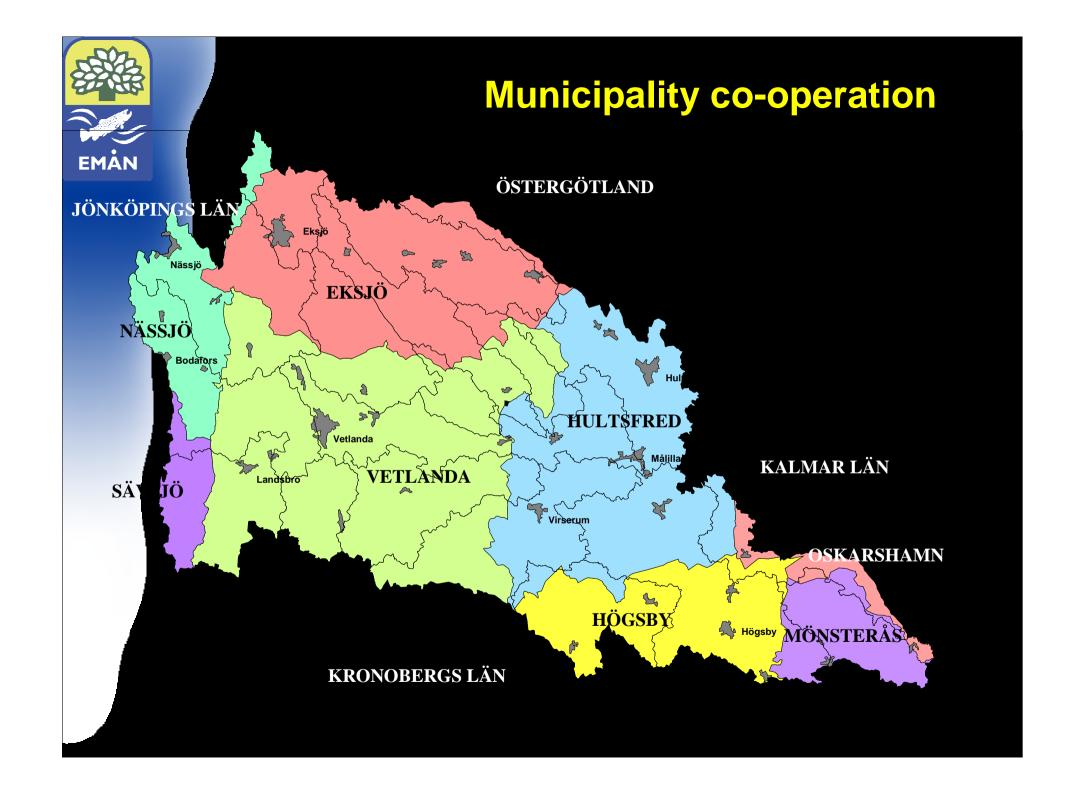


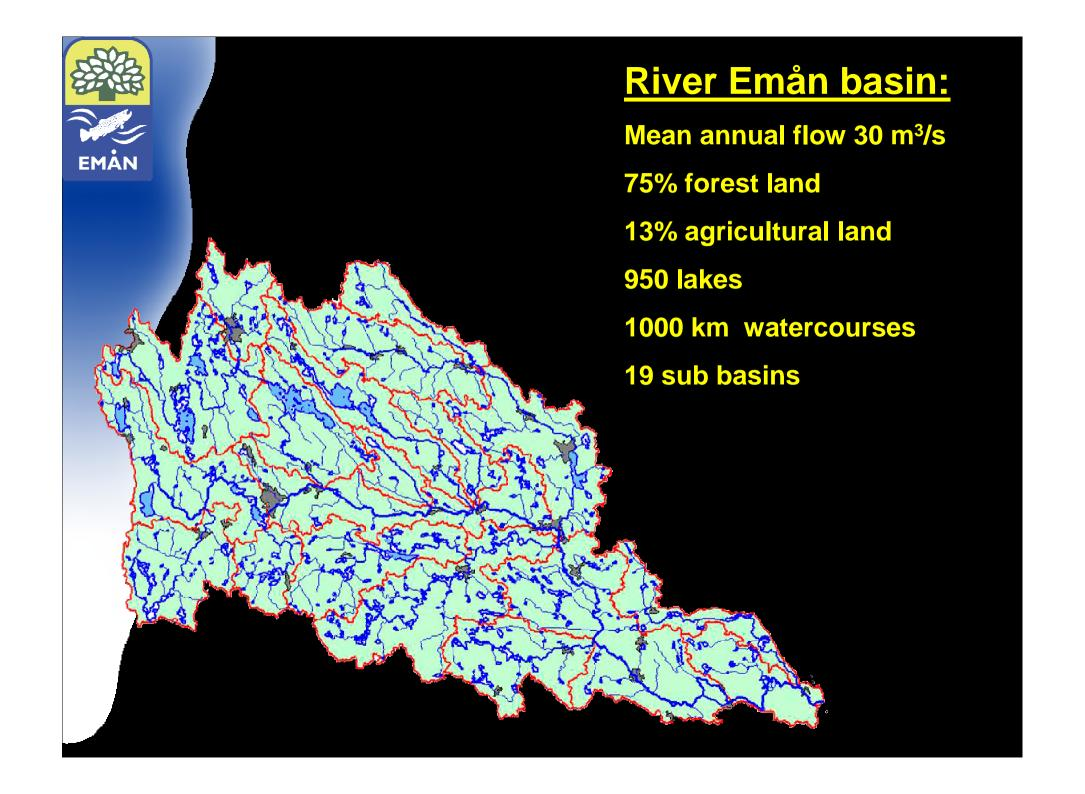
### River Emån basin:

4460 km² total area

- **80** 000 inhabitants
- 8 municipalities
- **2** counties

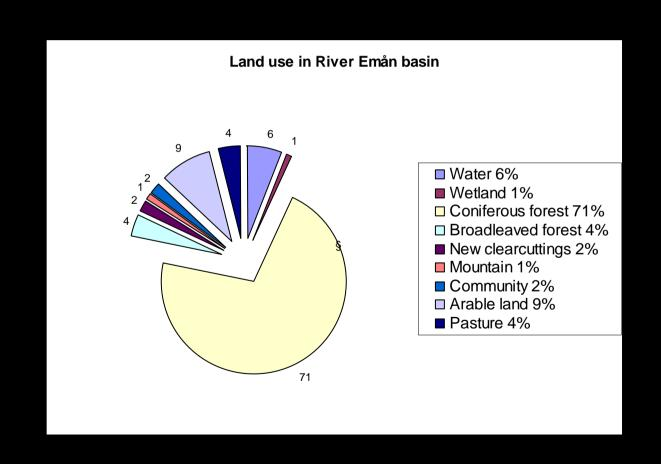








# Land use in River Emån Basin

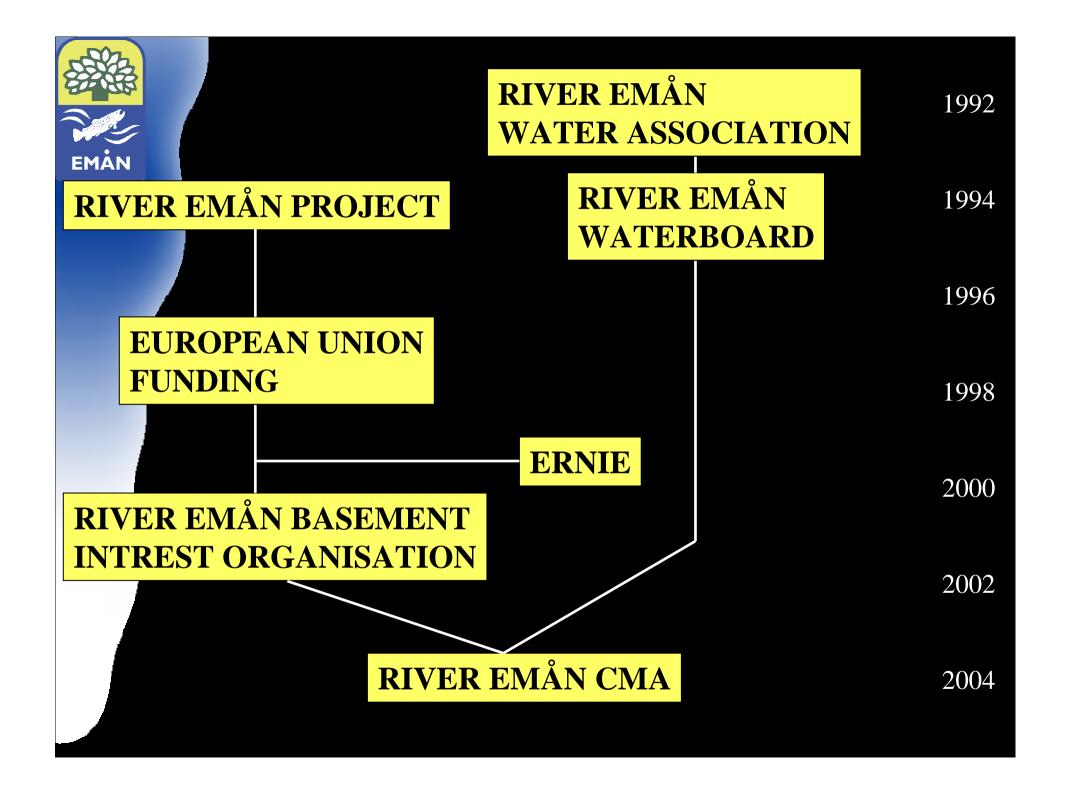




### Who are we?



- Non government organisation (NGO)
- Service organisation for the municipalities
- Service organisation for the county administration
- Service organisation for other stakeholders
- •Umbrella forum according to European Water Framework Directive
- •Consultancy for biotope restoration, fish bypass, lake remediation etc.






### River Emån CMA Board

#### **Ordinary members**

Vetlanda municipality Eksjö municipality **Hultsfreds municipality** Högsby municipality **Regional authority F** Regional authority H **Industry representatives Industry representatives** NGO's Touristentrepreneur **Sportfishing Forestry owners** Arla Foods (agriculture)

#### **Replace members**

Sävsjö municipality Nässjö municipality **Oskarshamns municipality** Mönsterås municipality Regional authority F Regional authority H **Industry representatives Industry representatives** NGO's **Turist information centre Fishwaterowners association National forestry authority Farmes organisation** 



#### River Enån CMA staff:

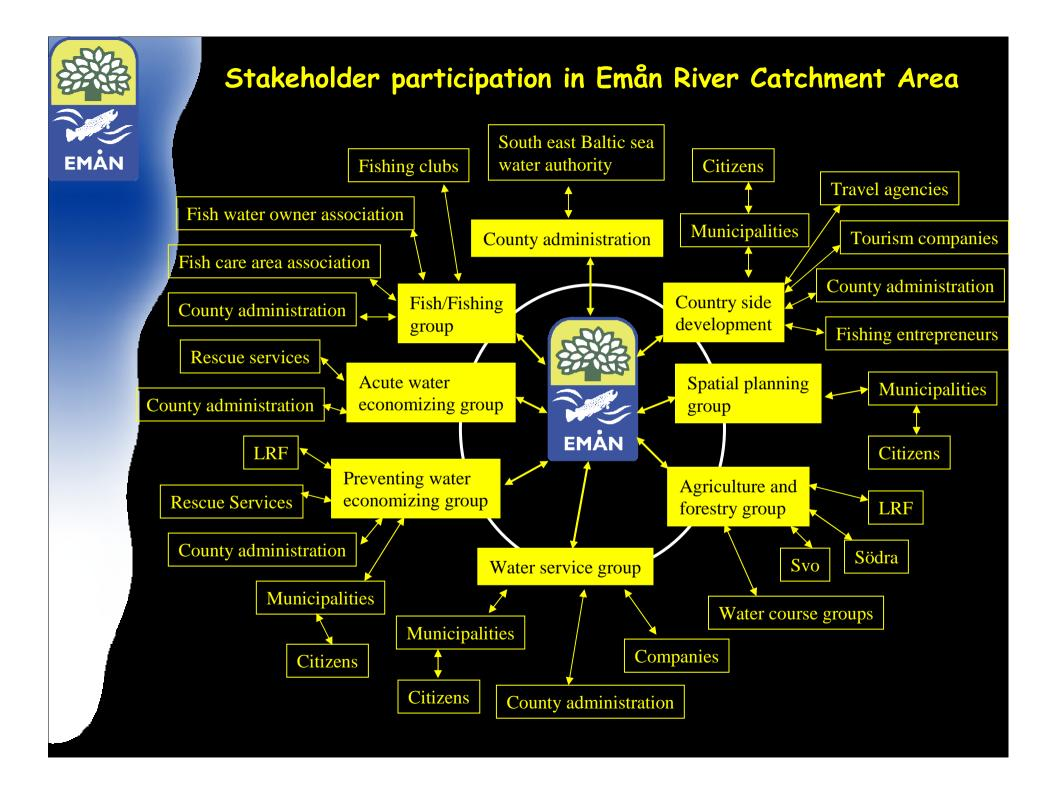
Bo Troedsson – Executive Manager

Peter Johansson – Fishing biologist

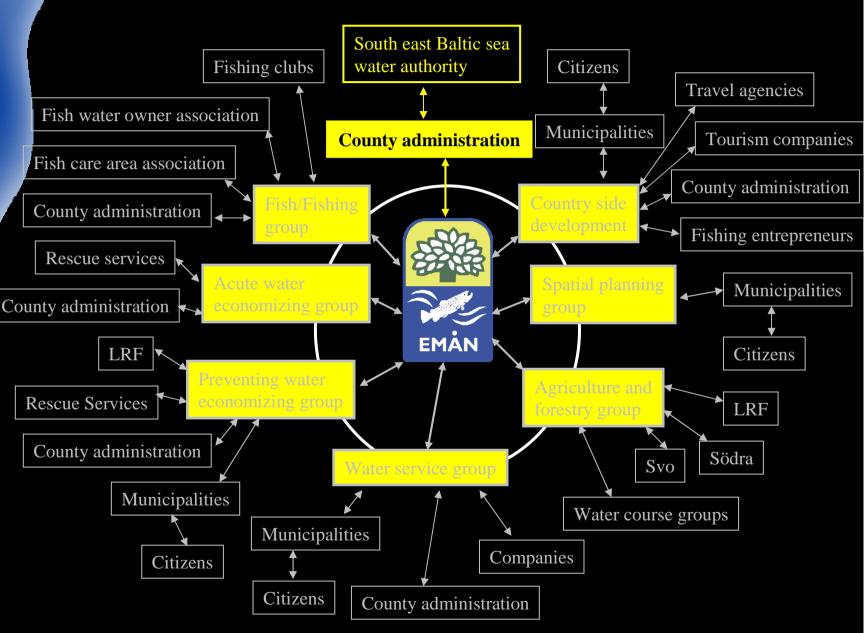
Hans Månson – Country side development

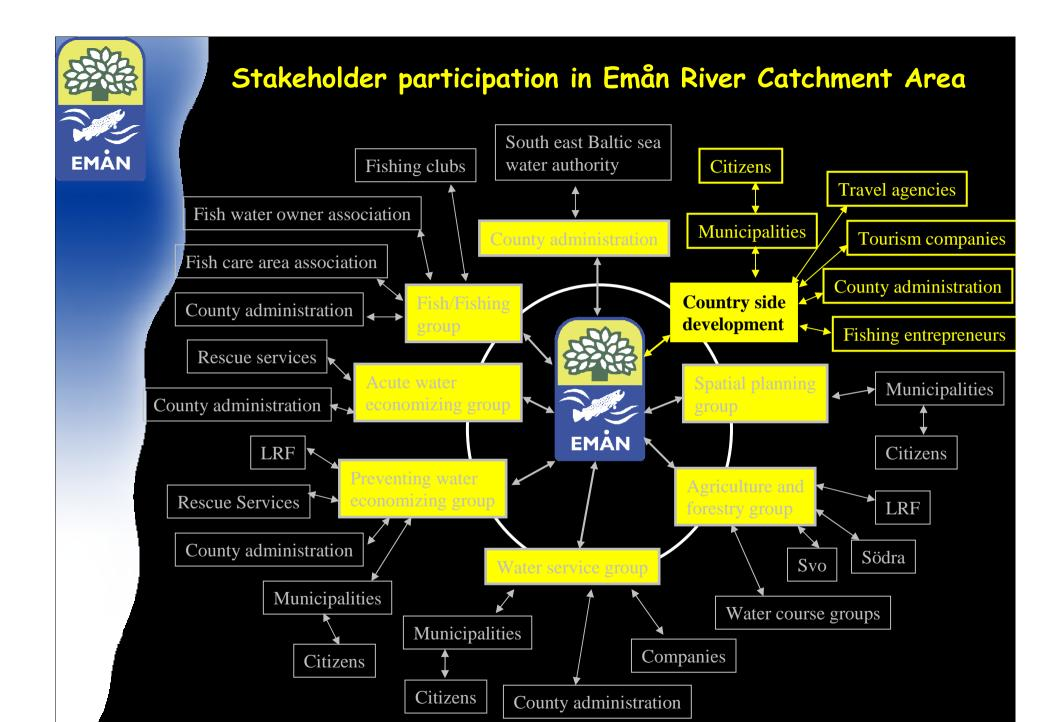
Thomas Nydén – Limnologist

Anna Nivfors – Water control coordinator

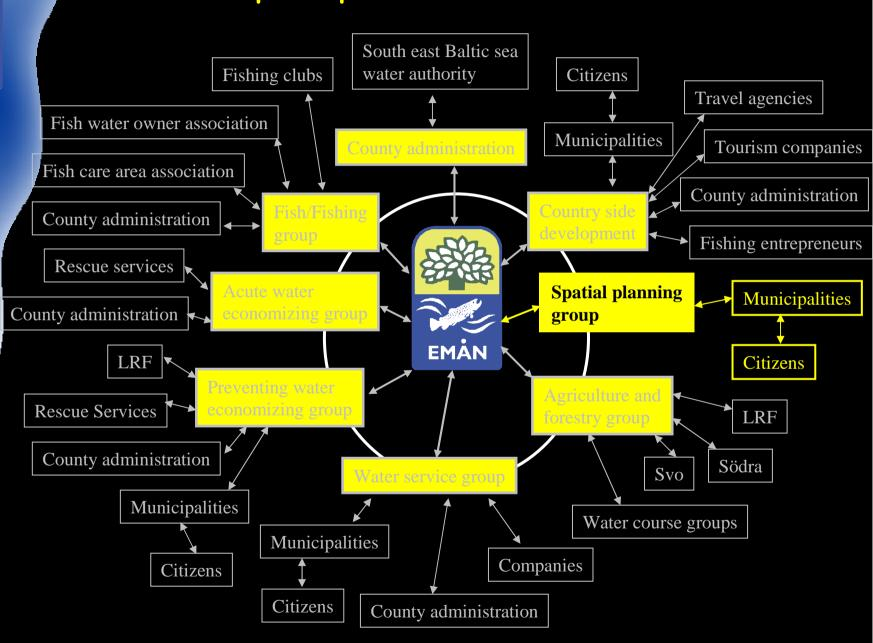




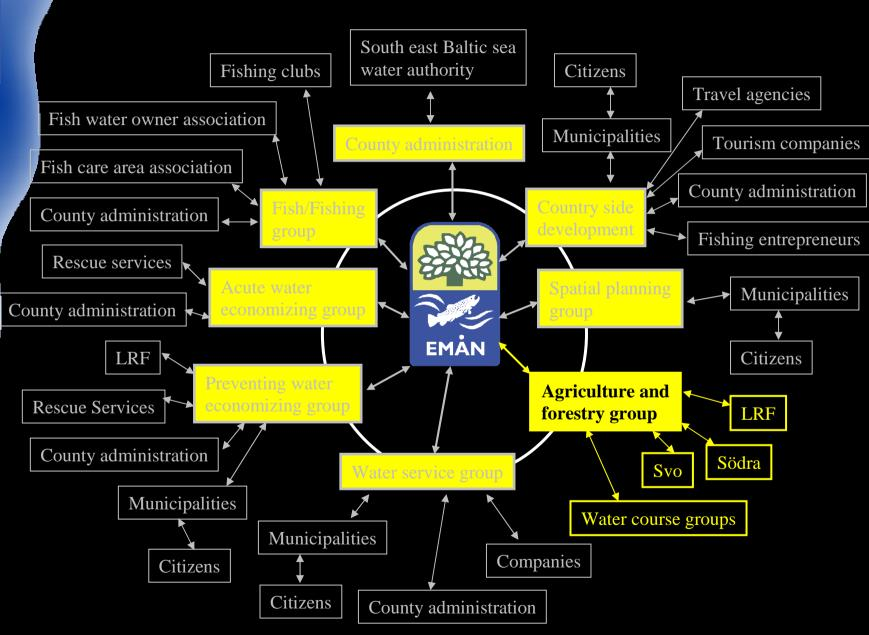




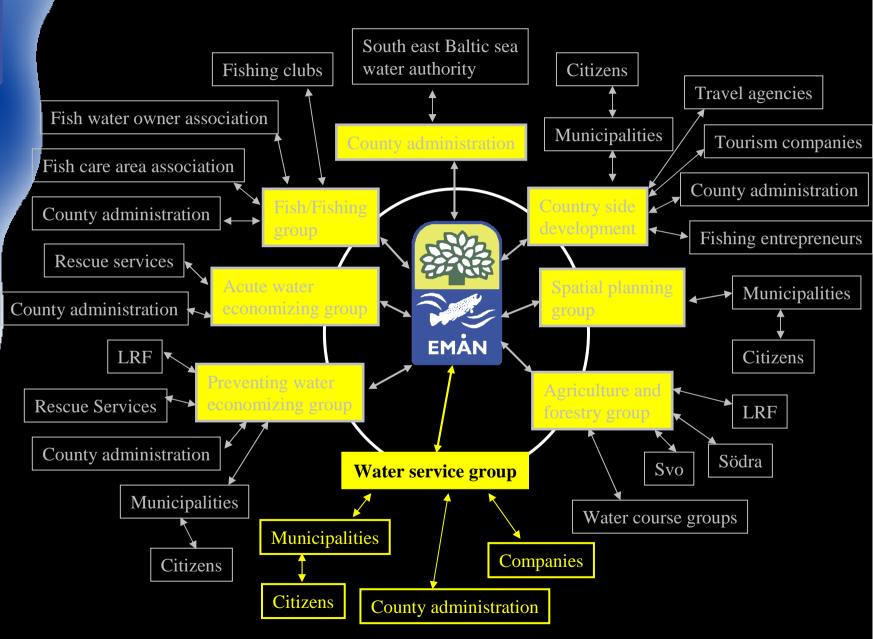


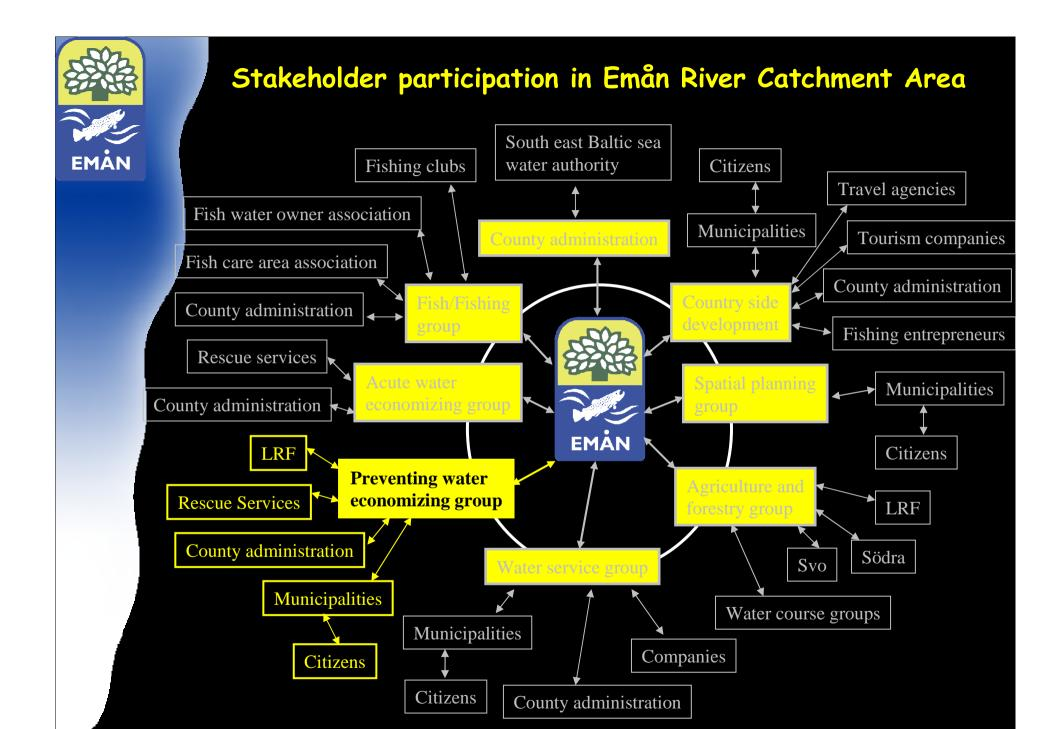




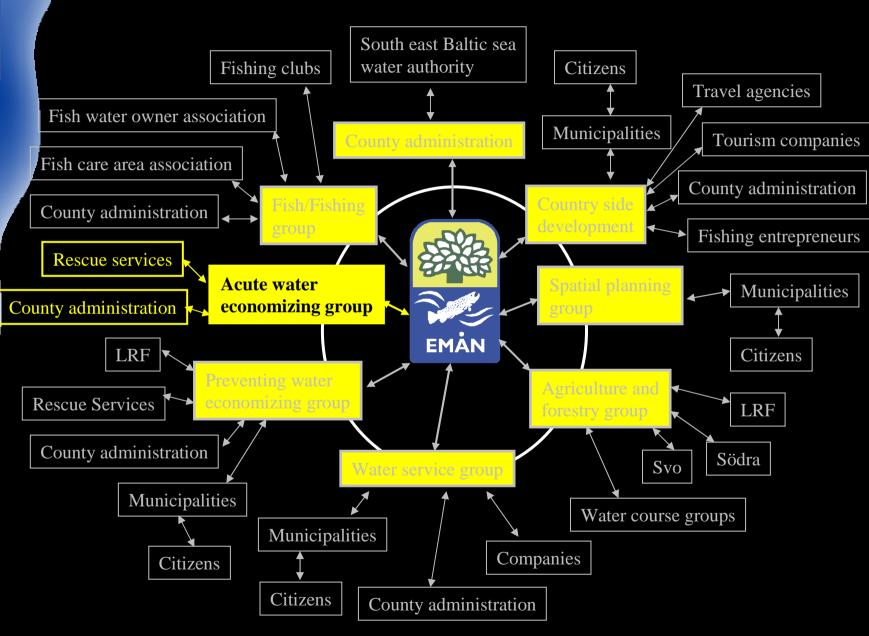


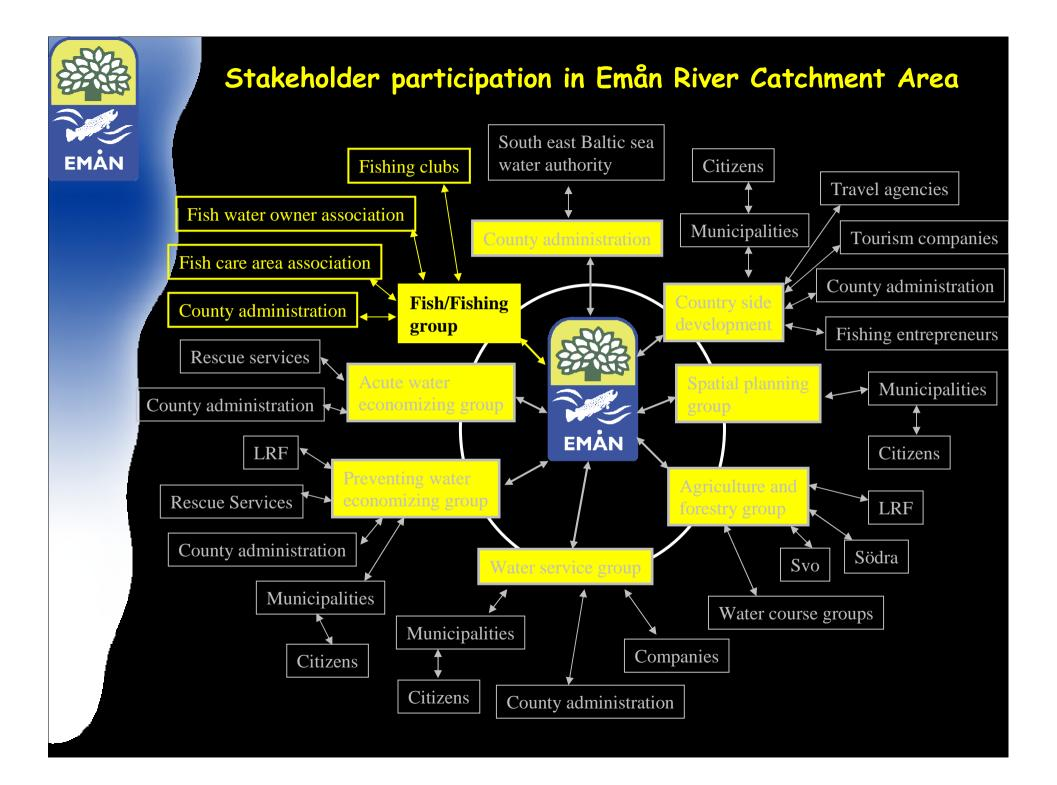






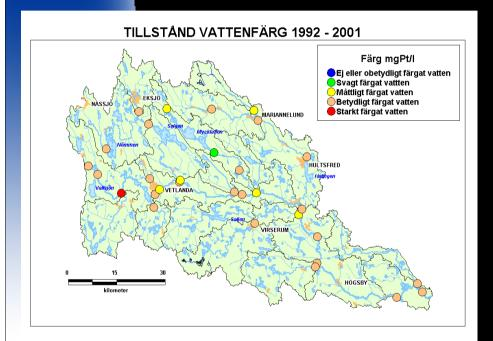




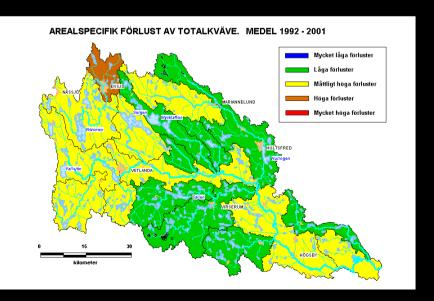




# **Monitoring**









# Water regulation management



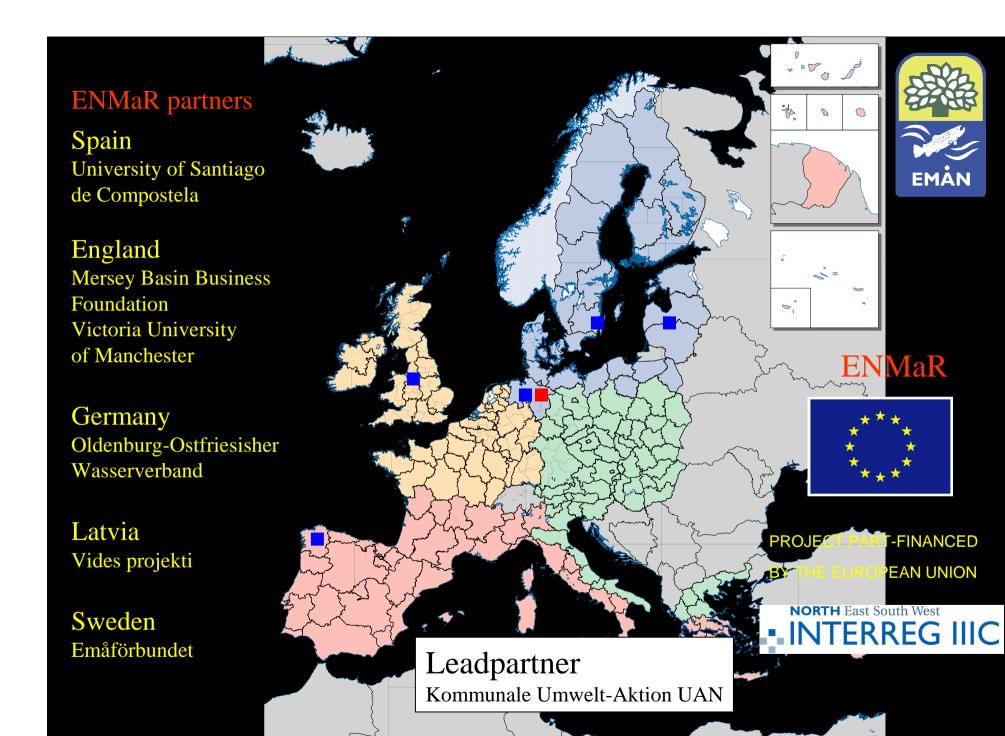






### Countryside development

- Co-operation between sportfishing etrepreneurs
- Co-operation between visiting targets
- Co-operation between tourism information centres
- Training and education





## Lake remidiation



- •260 000 m3 paperfibre
- •Hg kontaminated
- •120 million N\$

River Eman CMA was responsible for the environmental control





# **Lake limeing**

3000 ton limestone annual

75 lakes







# **Develope Sportfishing**

Building fishways



Develop sportfishing



Fast growing seatrout






### Biological restauration





Information for schoolchildren





# Water course groups





### Project plan







**Collaboration Program between Namibia Nature Foundation /** 

**Every River has its People and** 

**River Eman Catchment Management Association** 

Project period 2008 - 2012



### Economy

- •Municipalities
- County authorities
- •Member fees
- •Pulp Mill
- Municipality company
- •Monitoring programme members
- Consultancy
- •European Union funding



# Thank you for your attention

www.eman.se